F

Bishopstown to City

Sustainable Transport Corridor Emerging Preferred Route

Public Consultation June 2022









Contents

1. Introduction	4
 Investing in Cork's Future: Cork Metropolitan Area Transport Strategy (CMATS) Reimagining Public Transport in Cork What is BusConnects Cork? What is the Sustainable Transport Corridor Project? Potential Road Layout What are the benefits of the Sustainable Transport Corridor Project? Emerging Preferred Routes 	4 6 9 10 10 12
2. Emerging Preferred Routes	14
 2.1 Emerging preferred route for Bishopstown to City 2.2 Bishopstown to City Overview 2.3 Key Facts 2.4 Understanding the terminology 	14 14 21 22
3. Understanding Potential Challenges and Ways to Mitigate	24
3.1 Overview3.2 Challenges and how we will mitigate to address them	24 25
4. The Process for the Acquisition of Land	28
4.1 How the Project will progress through public consultations until Formal Planning	30
 5. How to take part in the public consultation and have your say 5.1 If a property owner has land that may be impacted 5.2 General queries 5.3 How to send a submission 	32 32 32 32
6. Appendices	34
Index Map Route Maps	35 36

1. Introduction

1.1 Investing in Cork's Future: Cork Metropolitan Area Transport Strategy (CMATS) - Reimagining Public Transport in Cork

The National Transport Authority (NTA) is committed to enabling Cork's growth potential and supporting its future development. That's why the NTA has been working in partnership with Cork City Council, Cork County Council, Irish Rail, Bus Éireann and Transport Infrastructure Ireland, to develop, and now implement the Cork Metropolitan Area Transport Strategy (CMATS).

Adopted in 2020, CMATS will deliver an accessible, integrated transport network that enables the sustainable growth of the Cork Metropolitan Area as a dynamic, connected, and internationally competitive European city region.

CMATS is about creating a liveable city and connected communities by giving everybody the opportunity to access sustainable public transport options, along with radically improved cycling and walking infrastructure.

Putting transport at the heart of the vision for Cork

CMATS sets out an ambitious vision to deliver an accessible, integrated transport network that enables the sustainable growth of the Cork Metropolitan Area as a dynamic, connected, and internationally competitive European city region.

The implementation of CMATS is aligned with a broad national policy framework, supporting regional development, economic growth, climate action and investment in sustainable transport. This framework includes:

- National Development Plan 2021-2030
- Olimate Action Plan 2021
- National Planning Framework 2040
- National Sustainable Mobility Policy

Cork Metropolitan Area Transport Strategy (CMATS) means:

A multi-billion Euro investment in transport for the Cork Metropolitan Area over the next two decades delivering;

- A transformed bus system BusConnects Cork;
- An enhanced commuter rail system Cork Commuter Rail Programme;
- A new east-west light rail line Luas Cork;
- A comprehensive cycling network providing safe cycling facilities across the region;
- Various new road links and road improvements plus park & ride provision; and
- Enhanced pedestrian facilities.

CMATS will result in more than half of all journeys in the morning peak being made by public transport, cycling and walking when the Strategy is delivered compared to just 26% at present.



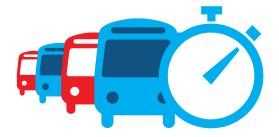
1.2 What is BusConnects Cork?

To help Cork city and county fully realise this vision for the future, the NTA is planning an investement of half a billion Euro to develop Sustainable Transport Corridors, revamping key roads and streets to enhance provision for buses, cyclists and pedestrians, as a key component of BusConnects Cork.

For the people of Cork, this investment will mean greater connectivity to employment, to education, to family and friends, to retail and to the burgeoning social and cultural fabric of the region.

This will help the city achieve its climate goals, become more sustainable, contribute to growing the economy, improve accessibility and drive down journey times in the city.

BusConnects is the NTA's programme of bus service improvement in Irish metropolitan areas. BusConnects Cork will entail a €600m investment and includes nine measures which will transform Cork's bus system, making public transport more useful to more people. BusConnects Cork will enhance the capacity and potential of the public transport system. It will support the delivery of a low carbon and climate-resilient public transport system in addition to greatly improving accessibility to jobs, education whilst playing a key role in regeneration and improvements to public realm and City Centres.



Enhance the capacity and potential of the public transport system by improving bus speeds, reliability and punctuality through the provision of bus lanes and other measures to provide priority to bus movement over general traffic movements



Support the delivery of an efficient, low-carbon and climate-resilient public transport service, which supports the achievement of Ireland's emission-reduction targets




Enable compact growth, regeneration opportunities and more effective use of land in Cork, for present and future generations, through the provision of safe and efficient sustainable transport networks



Improve accessibility to jobs, education and other social and economic opportunities through the provision of improved sustainable connectivity and integration with other public transport services

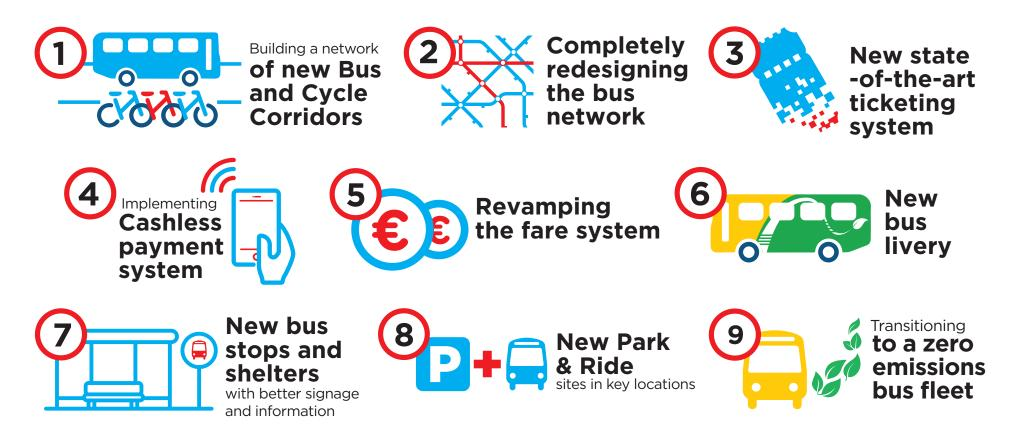


Ensure that the public realm is carefully considered in the design and development of the transport infrastructure and seek to enhance key urban focal points where appropriate and feasible



Enhance the potential for cycling by providing safe infrastructure for cycling, segregated from general traffic wherever practicable

BusConnects Cork aims to overhaul the current transport system in the Cork Metropolitan Area through:



A number of the initiatives are already underway including the **redesigning of the Bus Network** in the Cork metropolitan area which had two rounds of public consultation during 2021. The Final Redesigned Bus Network for Cork was recently published and will be implemented during 2023 / 2024.

The restructuring of the fare system

with a new 90-minute fare, that will allow passengers to take multiple trips on various modes of transport within 90 minutes of one another without incurring any additional financial penalty. Transitioning the bus fleet from diesel to fully electric zero-emissions vehicles is also a cornerstone of the BusConnects programme. This transition is already underway in Ireland's major cities with the first fully electric buses for Cork planned to be delivered in 2023.

1.3 What is the Sustainable Transport Corridor Project?

The proposals are to invest in Sustainable Transport Corridors that will have continuous bus priority – generally, a continuous bus lane in each direction, but other arrangements are used in constricted locations. This will remove the delays currently being experienced by the bus system, which will grow worse as congestion increases, and allow the buses to transport their many thousands of passengers with greater certainty about the arrival times to their destinations.

Along these corridors, we also intend to provide segregated cycle tracks in each direction, separated as far as is practically possible from general traffic. In areas where this may prove difficult to achieve, we intend to provide offline cycle tracks, where a cycle track will divert off the Sustainable Transport Corridor and onto a quieter road or purpose-built cycleway, before re-joining with the corridor. The proposed Sustainable Transport Corridors will feature new cycling and walking infrastructure as well as improving bus priority on roads and streets in Cork. The new corridors will help improve the number of people walking and cycling to work and college, shopping, meeting friends; while radically improving the frequency and reliability of bus services across the city.

93km of bus lane/

bus priority **112km** of cycle facilities (one direction) delivering 56km of the cycle network

1.4 Potential Road Layout

To create the Sustainable Transport Corridors changes to current road layouts will need to be designed and built. The new design will allow for improved footpaths, segregated cycle tracks where achievable and dedicated bus lanes to remove the buses from congestion. An example of a road layout is shown below – however, this layout is only possible in certain areas.

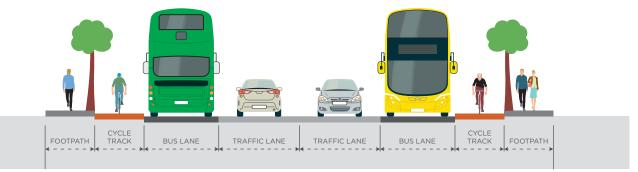
All of the routes are at Emerging Preferred Route (EPR) options at this stage. There will be extensive public consultation undertaken in relation to these proposals and it is likely that various refinements and changes will be incorporated as that public engagement and dialogue progresses.

1.5 What are the benefits of the Sustainable Transport Corridor Project?

The Sustainable Transport Corridors being proposed to realise the vision of the Cork Metropolitan Area Transport Strategy will achieve a number of benefits which will have far-reaching influence on all modes of transport in Cork.

1.5.1 Improved Bus Journey Times

By improving the roads and infrastructure that the bus services operate on, ultimately BusConnects Cork will achieve a much more efficient bus system for Cork. By improving bus priority across the city, journey times will be reduced and will become much more predictable.



Consistently faster and more predictable journey times means a more reliable bus system. This improved reliability will make public transport in Cork more appealing to more people, and resourcing the bus services with drivers and buses will become more streamlined.

1.5.2 Better Environment for Cyclists

BusConnects Cork entails much more than just investment in buses and bus lanes, in fact, this plan will provide much needed cycling facilities and make it easier, safer and more attractive to cycle around the Cork City region.

Only 1% of the 803,000 trips that are made in the Cork Metropolitian Area on an average weekday are made on bicycles. A significant factor in the low number of cyclists is the lack of safe cycling infrastructure and the Sustainable Transport Corridor Project aims to significantly improve this by building a network of cycle lanes and cycle tracks that will make up the core of the region's cycling network.

The major Sustainable Transport Corridors across the metropolitan area are also the main

cycling arteries. The reconfiguration of these roads for bus lanes provides the opportunity to transform the cycling infrastructure at the same time.

On each of the 12 Sustainable Transport Corridors, our objective is to invest in and provide high-quality cycling facilities, segregated from the bus lanes and general traffic lanes as far as is practicable. Approximately 112km of cycle facilities (in one direction) will be built which will deliver 56km of the cycle network. A better cycling network is good for all transport users. It avoids cyclists sharing general traffic lanes or bus lanes with buses and will remove many of the conflicts between general traffic, buses and cyclists. The cycling infrastructure delivered under this programme will form the core of the region's cycling network and deliver a radical stepchange in cycling facilities in Cork.

1.5.3 Enhanced Facilities for Pedestrians

Cork's pedestrian facilities have been a concern in many areas for many years.

A key component of the Sustainable Transport Corridors project is to use this unique opportunity to create a better environment for pedestrians as we improve these corridors. In particular, we will look to add new footpaths in areas where they are currently lacking, improve the quality of footpaths and pedestrian crossings, as well as expanding pedestrian facilities at junctions. We will also enhance key local centres with public realm improvements including additional landscaping and outdoor amenities.

1.5.4 Sustainable and Liveable City

BusConnects Cork is about making sustainable transport a better and more accessible option. By providing a high-quality, frequent and reliable bus service, and improving cycling and pedestrian infrastructure, we can make Cork a more attractive place to live, work and visit. Moving some people from their cars onto buses, bicycles and footpaths will make Cork a less congested, and more climate friendly region. More areas of the region will be accessible by public transport and the inclusion of people with additional needs will be carefully considered at all stages of the design process. Effective and accessible public transport will allow people of all ages and abilities to reach their full potential and participate wholly in society.

1.5.5 Supporting the Economy

A well-functioning public transport system is a basic requirement for any metropolitan area that aspires to provide plenty of employment opportunities for its people into the future. With bus and rail, Cork boasts some excellent services but if it is to achieve its potential as the fastest growing city in Ireland, and to continue to attract the best jobs and the best employers, we have to develop a transport system that will meet the needs of such a rapidly developing region.

Creating dedicated bus lanes and safer cycling facilities will make journeys by bus or on a bike more convenient, attractive and reliable. It will allow people to plan journeys with confidence and therefore make Cork a more attractive location for employers, leading to increased economic activity and the regeneration of the City. It will also make it easier for people to get out and enjoy the city and all it has to offer, which is good news for businesses in the city centre and beyond.

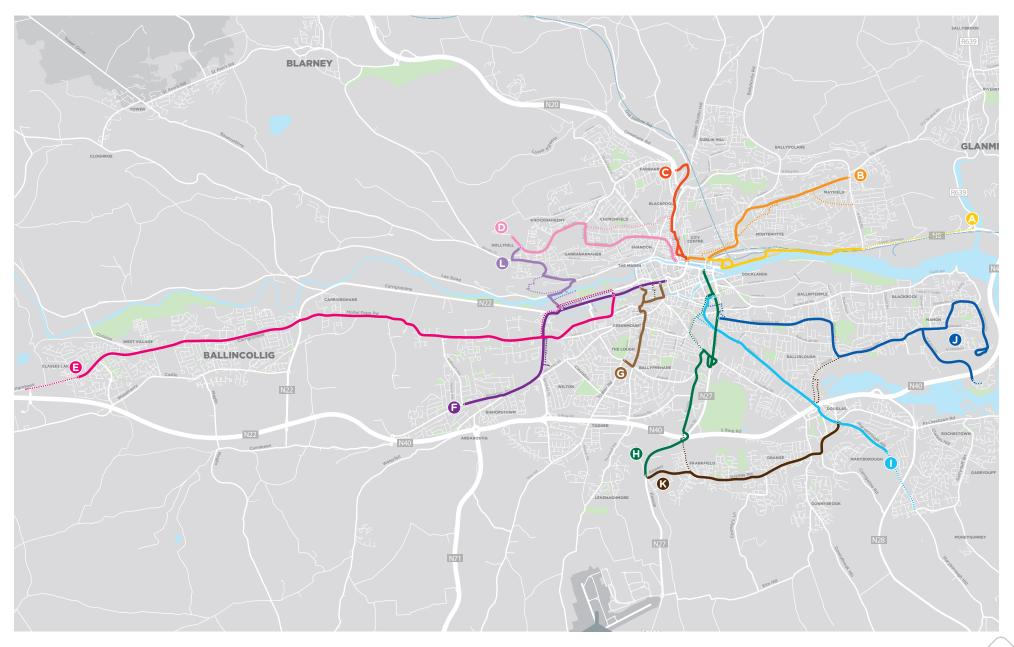


1.6 Emerging Preferred Routes Sustainable Transport Corridors

- B Mayfield to City
- **Blackpool to City**
- Hollyhill to City
- **Ballincollig to City**
- **Bishopstown to City**
- **G** Togher to City
- (H) Airport Road to City
- **()** Maryborough Hill to City
- **J** Mahon to City
- **Kinsale Road to Douglas**
- **(D)** Sunday's Well to Hollyhill

Sustainable Transport Corridor

Alternative Cycle Facilities



2. Emerging Preferred Routes

2.1 Emerging Preferred Route for Bishopstown to City

The Emerging Preferred Route set out in this consultation document was identified following an assessment of various alternatives.

The route selection process involved identification and consideration of possible options taking account of criteria including local impacts on property frontage, existing traffic patterns and broad assessment of environmental impacts. A Feasibility Report setting out details of the assessment work undertaken is available on www.BusConnects.ie.

Arising from that work an Emerging Preferred Route has been identified for this corridor and public feedback on that proposal is now sought. It is important to know that this option is not adopted yet. Only following this public consultation and the review of the submissions received will a decision on the final Preferred Route be made.

2.2 Bishopstown to City Overview

The **Bishopstown to City Sustainable Transport Corridor (STC F)** commences at the junction of Melbourne Road/Curraheen Road and proceeds along Curraheen Road and on to Bishopstown Road. The corridor then passes Cork University Hospital and at the existing Wilton Roundabout turns north on to Wilton Road and continues to Dennehy's Cross. Along Wilton Road, cyclists are provided with an alternative parallel route to the east. This proposed alternative route will be a new off-road shared pedestrian/cyclist facility and will be accessible from Wilton Road, Glasheen Road and Magazine Road.

From Dennehy's Cross the corridor proceeds north along Victoria Cross Road and onto Western Road. As with Wilton Road, cyclists are provided with an alternative route to buses for a portion of the corridor, diverting from Western Road to the existing parallel route along Mardyke Walk. The cycle and bus corridors then merge at the junction of Donovan's Road/Western Road. The corridor then continues along the remainder of Lancaster Quay and Washington Street before terminating at the junction of Washington Street/Grand Parade. Dedicated cycle tracks or alternative off-corridor cycle facilities are provided along the entire length of STC F. Priority for buses is provided for the majority of the STC by using dedicated bus lanes in both directions and alternative measures at particularly constrained locations.

The following paragraphs will describe each section of STC F in more detail, identifying the measures proposed so that sustainable transport is prioritised.

2.2.1 Melbourne Road to Wilton Road

STC F commences at the junction of Melbourne Road/Curraheen Road. It is proposed to provide dedicated cycle infrastructure in both directions along the Curraheen Road from Melbourne Road to the Wilton Roundabout.

Inbound bus lanes (towards the city) are proposed along Curraheen Road between Hawke's Road and Bishopstown Road, and on Bishopstown Road between Bishopscourt Road and Wilton Road. There will be small gaps in provision where particular space constraints exist; at these locations, bus priority signals are proposed. In the outbound direction on Bishopstown Road, bus lanes are proposed between Wilton Road and the existing entrance to Aldi. Short sections of bus lane are proposed between Wilton Avenue and Bishopstown Court, and on Curraheen Road between Barrett's Lane and the approach to Melbourne Road. Bus priority signals are proposed at locations where bus lanes cannot be provided.

It is proposed to upgrade the Wilton Roundabout to a signalised junction to better cater for all transport modes, in particular making the intersection safer for cyclists and pedestrians. The signalised crossing between Cork University Hospital (CUH) and Wilton Shopping Centre will also be redesigned for improved pedestrian safety.

The bus and cycle infrastructure proposed will include the modification of the existing section of dual carriageway approaching the Wilton Roundabout and will permit right-turning traffic to exit the High Street retail zone and both the Aldi and Lidl supermarkets. In addition, enhancements to the public realm including new trees and green areas are proposed for this section of Bishopstown Road. New and improved bus stops are proposed along the entire section of the corridor with many bus stops being relocated to better serve users and to allow for the provision of the enhanced infrastructure.

Improvements and enhancements to urban spaces and the pedestrian/cycle environments are also proposed at numerous junctions along this section of the corridor as outlined in the following table.

To facilitate these sustainable transport improvements, it is proposed that limited land take will be required at the following approximate locations:

- Lands on both sides of Curraheen Road between Melbourne Road and Bishopstown Road including land from existing green areas at Westgate Road and Firgrove Avenue;
- Lands on the northern side of Bishopstown Road between Curraheen Road and Wilton Avenue;
- Lands from the existing green area at Bishopscourt; and
- Lands on Bishopstown Road opposite Wilton Avenue.



Proposed Enhancements to Urban Spaces and Pedestrian/Cycle Environment

Location	Proposed Enhancements
Curraheen Road, at junctions with Melbourne Road, Hawke's Road and Bishopstown Road.	Improvements to the existing signalised junctions prioritising pedestrian and cycle friendly design.
Curraheen Road, approaching Barratt's Lane.	Relocated pedestrian crossing to facilitate easy access to new bus stops and generally improved permeability for pedestrians.
Bishopstown Road, at junction with Wilton Avenue and junction with Cork University Hospital/Wilton Shopping Centre.	Improvements to the existing signalised junctions prioritising pedestrian and cycle friendly design.
Wilton Roundabout.	Conversion of Wilton Roundabout to a signalised crossroad junction with pedestrian and cycle friendly design.

2.2.2 Wilton Road to Western Road (Bandfield)

At the junction of Wilton Road/Bishopstown Road the proposed STC routes for cyclists and buses diverge. Buses continue on Wilton Road, whilst cyclists are provided with new infrastructure along Glasheen Road through Liam Lynch Park and onto a new shared facility with pedestrians which will run parallel to Wilton Road through the Presentation Brother's College sports grounds.

Cyclists will be provided with a two-way cycle track along Glasheen Road between Wilton Road and Liam Lynch Park. The two-way cycle facility will continue through the green area adjacent to Liam Lynch Park and then becomes a shared "Quietway" on Liam Lynch Park Road before turning onto the proposed off-road pedestrian/cycle facility. This proposal includes direct access for cyclists to CUH from Liam Lynch Park by means of a two-way cycle track crossing Wilton Road.

Bus lanes are proposed in both directions along Wilton Road between Bishopstown Road and Dennehy's Cross. The existing junction on Wilton Road with Liam Lynch Park will be closed to general traffic (Liam Lynch Park will remain accessible for local traffic from the

At Dennehy's Cross the bus and cycle routes merge and the corridor travels along Victoria Cross Road where dedicated cycle and bus lanes in both directions are provided as far as the junction with Carrigrohane Road (at Victoria Cross). This will include the construction of a new pedestrian/cycle bridge crossing the Curragheen River adjacent to Victoria Bridge on Victoria Cross Road.

eastern approach).

Continuing east from the junction at Victoria Cross, cyclists are provided with a two-way cycle facility along the northern side of the corridor to connect with Mardyke Walk via Western Road. This will include the construction of a new pedestrian/cycle bridge crossing the River Lee adjacent to O'Neill Crowley Bridge on Western Road. On Mardyke Walk cyclists will avail of the existing Quietway and will tie back into the bus corridor at the junction of Donovan's Road/Western Road (Bandfield).

Proposed Enhancements to Urban Spaces and Pedestrian/Cycle Environment

Location	Proposed Enhancements
Glasheen Road, east of Wilton Roundabout.	Relocated pedestrian crossing to facilitate easy access to new bus stops and generally improved permeability for pedestrians.
Lands to the east of Wilton Road.	New shared pedestrian/cycle facility routing parallel to Wilton Road, through the grounds of Presentation College Brothers Sports Grounds, with connections to Liam Lynch Park, Wilton Road and Magazine Road.
Wilton Road, at existing pedestrian crossing from Liam Lynch Park to Cork University Hospital.	Improvements to the existing pedestrian crossing.
Wilton Road, at junctions with Wilton Gardens and Victoria Cross Road/Model Farm Road/Magazine Road (Dennehy's Cross).	Improvements to the existing signalised junction prioritising pedestrian and cycle friendly design.
Victoria Cross Road, at Victoria Bridge.	Provision an adjacent pedestrian/cycle facility to the east of the existing bridge.
Victoria Cross Road, at junctions with N22 Carrigrohane Road and Western Road.	Improvements to the existing signalised junctions prioritising pedestrian and cycle friendly design.

Bus lanes are proposed in both the inbound and outbound direction on Western Road between Carrigrohane Road and Donovan's Road.

New and improved bus stops are proposed along the entire section of the corridor with many bus stops being relocated to better serve users and to allow for the provision of the enhanced infrastructure.

Improvements and enhancements to urban spaces and the pedestrian/cycle environments are also proposed at numerous junctions along this section of the corridor as outlined in the following table.

To facilitate these sustainable transport improvements, it is proposed that land take will be required at the following approximate locations:

- Lands on both sides of Wilton Road between Wilton Roundabout and Dennehy's Cross;
- Lands on the northern side of Glasheen Road between Bishopstown Road and Summertown Road;
- Lands from the existing green area within Liam Lynch Park;

- Lands to the north of Liam Lynch Park Road and within the Presentation Brother's College Sports Grounds;
- Lands on both sides of Victoria Cross Road between Dennehy's Cross and Farranlea Road;
- Lands on the eastern side of Victoria
 Cross Road between Farranlea Road and
 Carrigrohane Road;
- Lands on the northern side of Victoria Cross Road between Carrigrohane Road and Western Road;
- A small section of land on the both sides of Western Road at the Sacred Heart Church; and
- Sections of land take along Western Road between the junction with Victoria Cross Road and the junction with Donovan's Road.

2.2.3 Western Road (Bandfield) to Grade Parade

Continuing east from the junction of Western Road/Donovan's Road (the Bandfield) both cyclists and buses travel along the remaining section of Western Road, Lancaster Quay and Washington Street.

Dedicated cycle infrastructure is proposed on the entire length of this section. Along this portion of STC F sections of dedicated bus lanes are proposed along with a revised approach to traffic management and traffic flow that will further support improved bus journey time reliability.

The following changes to traffic flow are proposed:

- Inbound and outbound general traffic flow from Western Road will continue to Dyke Parade, which will become a two-way traffic route;
- Sheares Street will also become a two-way traffic route to the junction with Grattan Street/Courthouse Street;
- From Courthouse Street, inbound general traffic will continue through to Liberty Street, turning right to Cross Street (which will be converted to a one-way southbound route) and then turn left to Washington Street;
- Outbound general traffic on Washington Street seeking to route west will be



diverted via Courthouse Street (which will be converted to a single-lane, one-way northbound traffic route) and then will turn left to Sheares Street and travel west along Dyke Parade;

- Outbound general traffic on Washington Street will also be diverted via South Main Street/Proby's Quay/Bishop Street/Sharman Crawford Street/Wandesford Quay before routing back on to Washington Street in order to then continue west to access Donovan's Road;
- Inbound and outbound general traffic flow from Donovan's Road will route onto Lancaster Quay/Washington Street as far as the junction with Mardyke Street, at which point this traffic will be diverted to Dyke Parade, and outbound traffic on Lancaster Quay will only be permitted to turn left to Donovan's Road (i.e., general westbound traffic from the city will not be permitted to access Western Road via Lancaster Quay, but will access it via either Courthouse Street/Sheares Street/Dyke Parade or Mardyke Street/Dyke Parade);
- The connection from Lancaster Quay through to Western Road (at the junction

with Donovan's Road) will become a busonly section, with a proposed bus gate to permit two-way bus and cyclist flow but to prohibit through-traffic flow;

- Woods Street, north of the junction with Lynch's Street will be closed to general traffic (which would instead be diverted to Mardyke Street) in order to facilitate improved pedestrian linkage through from Washington Street to Prospect Row at this location;
- Local access to Hanover Place and Hanover Street will be facilitated via Little Cross Street; and
- Traffic approaching from the north (via Grattan Street) seeking to travel east will be permitted to turn left to Liberty Street and right on to Cross Street, and traffic seeking to travel west would be permitted to turn right on to Sheares Street (which will be converted to a two-way traffic route).

The above proposed changes to traffic flow will then facilitate the implementation of an inbound bus lane between Mardyke Street and Grand Parade, and an outbound bus lane between South Main Street and Courthouse Street. The existing inbound bus lane on Sheares Street will also be retained to facilitate local bus turning movements (e.g., for local bus turning movements from Washington Street back to Dyke Parade via Mardyke Street and then back towards Liberty Street and Cross Street). The existing bus gate from Sheares Street to Courthouse Street will also be retained to facilitate this movement. The proposed bus gate on Western Road to the west of Donovan's Road will also restrict through-traffic flow between Western Road and Lancaster Quay.

New and improved bus stops are proposed along the entire section of the corridor with many bus stops being relocated to better serve users and to allow for the provision of the enhanced infrastructure.

Improvements and enhancements to urban spaces and the pedestrian/cycle environments are also proposed at numerous junctions along this section of the corridor as outlined in the following table.

Proposed Enhancements to Urban Spaces and Pedestrian/Cycle Environment

Location	Proposed Enhancements
Western Road, at old Eye, Ear and Throat Hospital.	New pedestrian crossing to facilitate easy access to new bus stops and generally improved permeability for pedestrians.
Western Road, at junction with Mardyke Street.	Improvements to the existing signalised junction prioritising pedestrian and cycle friendly design.
Woods Street, north of junction with Lynch Street.	Conversion of this section of Woods Street to a pedestrian-only area, with improved/expanded footpaths provided.
Courthouse Street.	Footpath widening works on both sides of the street.
Washington Street, at junctions with Courthouse Street, South Main Street and Grand Parade.	Improvements to the existing signalised junctions prioritising pedestrian and cycle friendly design.

To facilitate these sustainable transport improvements, it is proposed that limited land take will be required at the following location:

 Lands on the south side of Sheares Street and to the east of Woods Street.

2.3 Key Facts

Approximate number of properties that may be impacted	201
Approximate number of on-street parking spaces that may be removed	2
Approximate number of roadside trees that may be removed	91
Approximate STC route length	5.3km
Approximate cycle route length	10.3km (3.2 km inbound + 3.2km outbound segregated cycle track + 2km quiet route each)
Current bus journey time	up to 35 mins
BusConnects journey time	19 mins
Future bus journey time without BusConnects	42 mins

2.4 Understanding the terminology

1. Sustainable Transport Corridor (STC):

Part of the overall BusConnects Programme is to create 12 Sustainable Transport Corridors (STC). A STC is an existing road with bus priority so that buses can operate efficiently, reliably and punctually. This generally means full length dedicated bus lanes on both sides of the road from start to finish of each corridor or other measures to ensure that buses are not delayed in general traffic congestion. The bus lanes will be alongside general traffic and segregated cycle lanes/tracks where feasible.

2. Segregated Cycle Tracks:

A segregated cycle track is a separate section of the road dedicated for cycling only. This space will generally be isolated from other vehicular traffic by a physical kerb. Where it is not physically possible to have segregated cycle tracks there will be the option of quiet roads and shared cycling on reduced speed roads for cyclists.

3. Emerging Preferred Route (EPR):

Emerging Preferred Route (EPR) are the initial design options for each route which will now be subject to a non-statutory public consultation process. The EPR's, in some cases with multiple sub-options, are to inform the public of the likely layout of the roadway with the necessary STC infrastructure in place. They include possible impacts on front gardens, and likely changes to how traffic will operate to facilitate bus priority.

4. Bus Gate:


A Bus Gate is a sign-posted short length of stand-alone bus lane. This short length of road is restricted exclusively to buses, taxis and cyclists



plus emergency vehicles. It facilitates bus priority by removing general through traffic along the overall road where the Bus Gate is located. General traffic will be directed by signage to divert away to other roads before they arrive at the Bus Gate.

5. Signal Controlled Priority (SCP):

Signal Controlled Priority (SCP) uses traffic signals to enable buses to get priority ahead of other traffic on single lane road sections, but it is only effective for short distances. This typically arises where the bus lane cannot continue due to obstructions on the roadway. An example might be where a road has pinch-points where it narrows due to existing buildings or structures that cannot be demolished to widen the road to make space for a bus lane. It works through the use of traffic signal controls (typically at junctions) where the bus lane and general traffic lane must merge ahead and share the road space for a short distance until the bus lane recommences downstream. The general traffic will be stopped at the signal to allow the bus pass through the narrow section first and when the bus has passed the general traffic will then be allowed through the lights.



Signal Controlled Priority (SCP)



1. Traffic proceeds as normal.



2. As the bus approaches, the light signal changes to halt general traffic.





3. The bus has priority to4.proceed.jui

4. When the bus has cleared the junction, general traffic proceeds.

6. Toucan Crossing:

A Toucan Crossing is a roadway crossing designed to enable both pedestrians and cyclists to cross the road with purposefully designed signal controls.

7. Quiet Street Treatment:

Where STC roadway widths cannot facilitate cyclists without significant impact on bus priority, alternative cycle routes are explored for short distances away from the STC bus route. Such offline options may include directing cyclists along streets with minimal general traffic other than car users who live on the street. They are called Quiet Streets due to the low amount of general traffic and are deemed suitable for cyclists sharing the roadway with the general traffic without the need to construct segregated cycle tracks or painted cycle lanes. The Quiet Street Treatment would involve appropriate advisory signage for both the general road users and cyclists.

8. Urban Realm:

Urban Realm refers to the everyday street spaces that are used by people to cross, shop, socialise, play, and use for activities such as walking, exercise or commute to/from work. The Urban Realm encompasses all streets, squares, junctions, and other rights-of-way, whether in residential, commercial or civic use. When well-designed and laid out with care in a community setting, it enhances the every-day lives of residents and those passing through. It typically relates to all open-air parts of the built environment where the public has free access. It would include seating, trees, planting and other aspects to enhance the experience for all.

3. Understanding Potential Challenges and Ways to Mitigate

3.1 Overview

Investing in public transport in Cork is essential for the development of the city and with this comes a number of challenges. Developing onstreet sustainable transport infrastructure and investing in urban renewal involves many competing demands which have to be addressed in a balanced and realistic way. Cork is no different as the establishment of the city dates back to the 6th century. Whilst it has grown into a modern metropolitan city there are still many older guarters made up of narrow, winding and increasingly congested streets. Many of these streets are hilly with steep gradients, especially north of the River Lee. There are many streets with narrow or missing footpaths. The uniqueness of many parts of the city and the limitations of physical space to work with presents significant, but surmountable challenges for the provision of the required level of bus priority and cycling provision.

However, the NTA is committed to continuing its partnership with Cork City Council to mitigate any of the potential impacts of the infrastructural work and ensure that this €600 million investment in Cork is realised.

The NTA has significant experience of designing bus and cycle infrastructure and, importantly, engaging extensively with local communities, residents and businesses. We are acutely aware of the issues and concerns that may be raised regarding the impact of any change to road layout, loss of portions of gardens, parking and trees. All decisions taken by the NTA are to achieve better sustainable public transport options for people and address the climate crisis. Therefore, we endeavour to lessen likely impacts and where feasible find alternative solutions.

In addressing the likely challenges, people in all areas of the city will enjoy increased access to jobs, education and other essential services. Communities will benefit from increased walking and cycling infrastructure and urban renewal while businesses will enjoy greater connectivity to attract the best talent to the city.





3.2.1 Changes to Traffic Movement to improve Sustainable Transport Options

Considerations:

By creating more space and priority for buses and cycling, there will be changes to how the private car currently moves around the streets. Some roads may become one-way, new busonly sections will be introduced and in some places, general traffic will have to take new routes in and out of the city. Additional cycle routes will be built, generally segregated from vehicular traffic, and pedestrian crossings will be added and moved in some areas. These cycle routes along these key corridors are essential to generate the real benefits of cycling in the city.

Reducing and Balancing Potential Impact:

Where traffic is diverted and re-routed, adequate signage and road markings will be provided for people to navigate the new routes. While some access routes may change, vehicular access will be maintained to all properties.

3.2.2 Potential Acquisition of Portions of Gardens

Considerations:

There is very little unused space along many of the busy roads in the city and because of that, it will often not be possible to accommodate the bus lanes and cycle tracks in the width available. In order to achieve the required space, it will be necessary, in places, to acquire parts of the garden space of houses plus land in front of commercial properties, in order to allow the bus and cycle facilities to be provided. Where this is necessary there will be appropriate consultation and engagement with potentially impacted property owners.

Redesign & mitigation landscaping to balance the reduction of garden space:

Where lands, such as parts of gardens, are being acquired for widening – we will purchase the portion of front gardens from property owners; ensure new landscaping and replanting of the gardens as well as providing compensation for the garden portion loss and disruption.

3.2.3 To facilitate better walking and cycling there will be reductions of On-Street Parking

Considerations:

Because the proposed corridors travel through residential and business areas, there will be a need to reduce the amount of on-street parking to accommodate the new layouts.

To offset the reduction of on-street parking:

Where there is a loss of parking spaces and it is appropriate to provide replacement spaces, we will seek to provide, where feasible, alternative parking close by for residents and businesses.

3.2.4 Tree replanting to offset the potential removal of some existing trees

Considerations:

As with the need to remove some parts of front gardens and alter footpaths, there will also be a need to remove some trees along some of the corridors.

Comprehensive Tree Planting Programme:

The NTA will, however, endeavour to maintain as many mature trees as possible. Moreover, where trees have to be removed from roadsides and footpaths, we will put in place a comprehensive replanting programme. This programme will use mature or semi-mature ready-grown trees where appropriate and, where it is feasible, plant them as close as possible to the original locations. This will ensure that every tree removed will be replanted as part of the project.

3.2.5 Road Works and Construction Sites

Considerations:

Widening roads, and building bus and cycle lanes, requires a certain amount of construction work. There will be the excavation of the existing roads, plus parts of gardens and footpaths where needed. There will be resurfacing, kerbing, replanting and landscaping. During the construction stages, the construction sites will be localised and managed on a road by road basis. As with any worksite and road works, there will be a certain level of noise, dust and temporary traffic diversions.

Lessening any construction work effects:

Traffic management will be very important to keep the traffic moving whilst ensuring local access for people and deliveries is always maintained. In addition, where private and public walls or fencing are removed – we will rebuild new garden walls and replace fencing where gardens have been affected and shortened. Also, where public or commercial walls and fencing have been taken they will be rebuilt and replaced.

3.2.6 Investing in Urban Renewal and Increasing Pedestrian Facilities

We will look for areas along the busy corridors where it is possible to improve the existing local spaces and the existing landscaping. It is important to use this opportunity to not only replace what is removed but to enhance the local areas. To do so, we will provide funding support for urban centre improvements and creating attractive local environments.

3.2.7 Community Forums

A series of Community Forums will be established as part of efforts to engage with people and organisations across the city as plans for the Sustainable Transport Corridors are developed, finalised and progressed. The aim is to create two-way communications with local communities, allowing information and feedback to be exchanged in a convenient and comprehensive manner. It is envisaged that the meetings of the Community Forums will be chaired by an independent chairperson and will feature community associations, special interest groups, business organisations and local public representatives as well as personnel from the NTA. For information on how resident and community group representatives can become a member of a Forum please visit the website **www.busconnects.ie/cork**.



4. The Process for the Acquisition of Land

While extensive efforts will be made to minimise the impact on the grounds of private properties, there will be locations where additional road widening will be necessary. This may require, for example, the acquisition of parts of front gardens, walls, fences, gates, driveways and the rebuilding of those elements to enable the street widening. In such cases the following process will apply.

Firstly, the NTA will issue information letters to each land owner and/or occupier along the Sustainable Transport Corridors who might, potentially, be impacted by widening proposals. These are not formal compulsory purchase order (CPO) notifications – no final decision on the proposals have been made at this stage. The intention of these letters is to start a direct dialogue between NTA and the potentially impacted parties. After the issue of these information letters, design development and consultation will continue. During this time NTA will refine the design and consider options to reduce impacts on private lands. Direct dialogue between NTA and potentially impacted parties will continue to understand the likely impact of the proposed development and what arrangements can be made to reduce and, where possible, avoid those impacts.

At the end of the design process, probably early in 2024, the NTA will finalise the statutory planning documentation and submit formal consent applications to An Bord Pleanála for the proposed BusConnects schemes, including seeking confirmation to compulsorily purchase the necessary lands. It is at this stage that the NTA will serve formal notice on the actual impacted owners of land proposed to be compulsorily purchased for the projects.

It is then the role of An Bord Pleanála to decide whether or not the particular scheme should proceed to construction. Following receipt of the planning applications, there will be a period of statutory public consultation to allow those notified as being subject to some property acquisition, and the public at large, to make submissions and/or objections directly to An Bord Pleanála. This will be followed by an Oral Hearing by An Bord Pleanála if deemed necessary. The statutory process will conclude with a decision by An Bord Pleanála on whether to:

1. Approve the proposed scheme with or without modifications and subject to whatever environmental conditions it considers appropriate, or refuse to approve the proposed scheme; and

2. Confirm the CPO or any part thereof with or without conditions or modifications, or annul the CPO or any part thereof.

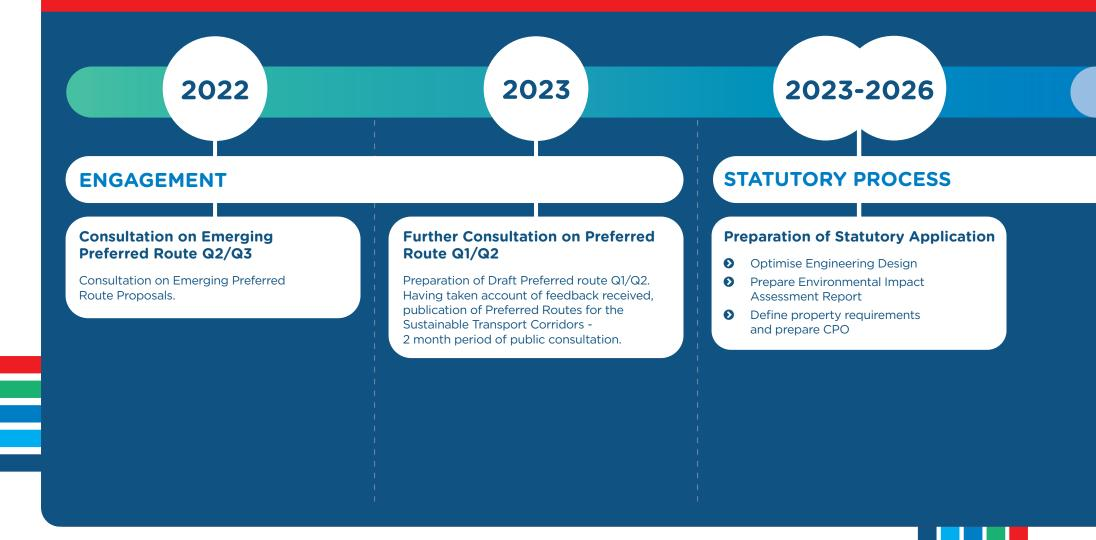
ante antes antes a

STREET, ST.

If An Bord Pleanála grants approval for the schemes, the NTA will, from 2025 onwards, commence valuations and negotiations to acquire the lands in the CPO, and progress construction of the projects. The compensation payable for any acquisition will include the value of the land being acquired plus any devaluation (if applicable) in the remainder of the property, disturbance/disruption costs and professional fees such as a valuers and/or solicitors required for the acquisition.

The construction of each corridor will take up to two years to complete. The construction start dates for each of the 12 corridors will be managed over the period 2025 through 2030.

4.1 How the Project will progress through public consultations until Formal Planning



2024-2025

2025-2030

An Bord Pleánala Applications

- Submission of Applications to An Bord Pleanála to approve the Proposed Scheme and to confirm the associated CPO
- Statutory Consultation in accordance with the legislative requirements
- An Bord Pleanála deliberations including an Oral Hearing where required
- An Bord Pleanála may:
 - Approve the Proposed Scheme with or without modifications and subject to whatever environmental conditions it considers appropriate, or refuse to approve the Proposed Scheme; and
 - **2.**confirm the CPO or any part thereof with or without conditions or modifications, or annul the CPO or any part thereof.

ACQUISITION & CONSTRUCTION

Construction Commences on a Phased Basis - Each corridor upgrade will take up to 2 years to complete

5. How to take part in the public consultation and have your say

Please remember that the plans that we are publishing are proposals and that no final decision has been made on these matters in advance of the public consultation. We welcome all of your views. Where you do not like a proposal, please consider suggesting an alternative solution or other option for consideration.

5.1 If a property owner has land that may be impacted

If your property is potentially impacted by the proposals, a letter will have been delivered to the property and details of how to engage with the NTA are detailed in that letter. A dedicated property liaison representative will be available to contact each property owner and provide regular updates on the project.

5.2 General queries

The project website www.busconnects.ie/cork has a dedicated Sustainable Transport Corridor section and all 12 Brochures are available to view and download. General queries can be sent by email to corkstc@busconnects.ie

For queries where the information is not available on the website please contact -**1800 303 653**

5.3 How to send a submission

We are inviting submissions in relation to the proposals set out in this Emerging Preferred Routes Document.

Written submissions and observations may be made by:



Online: Click on "Public Consultation" section of the Sustainable Transport Corridor page on our website: https://consult.nationaltransport.ie

Or by post to:



Cork Sustainable Transport Corridors Project, National Transport Authority, Dún Scéine, Harcourt Lane, Dublin 2 DO2 WT20



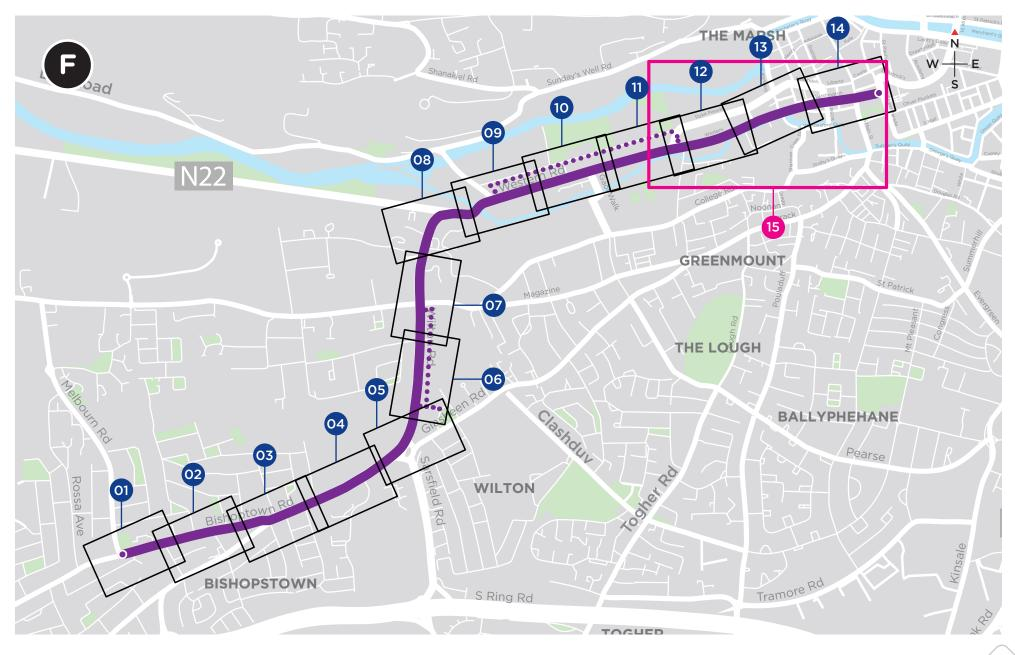
Ε

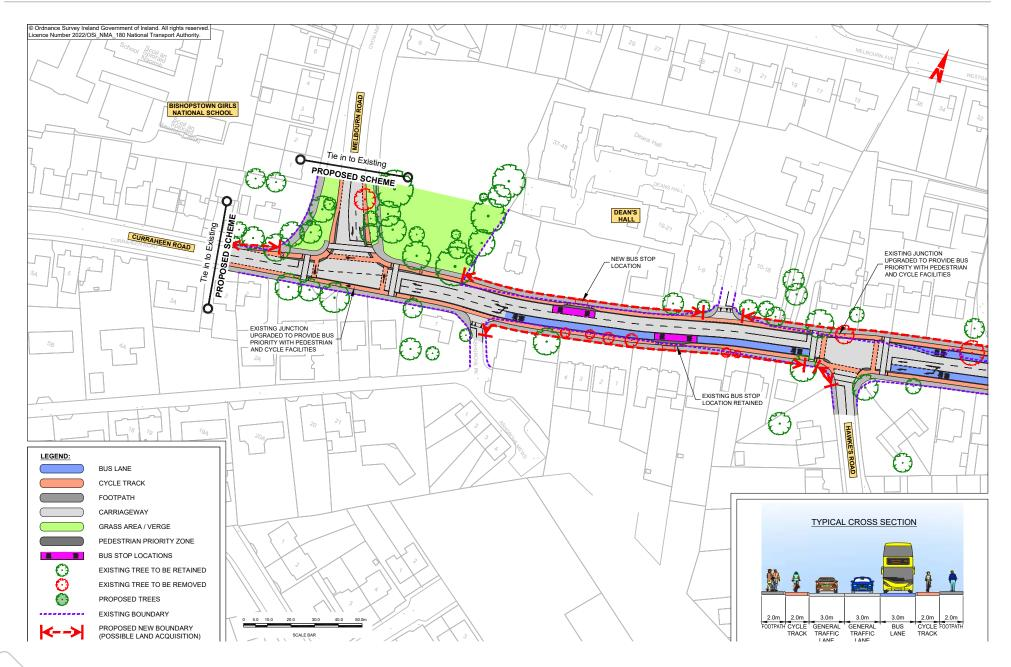
PERMIT

10.000

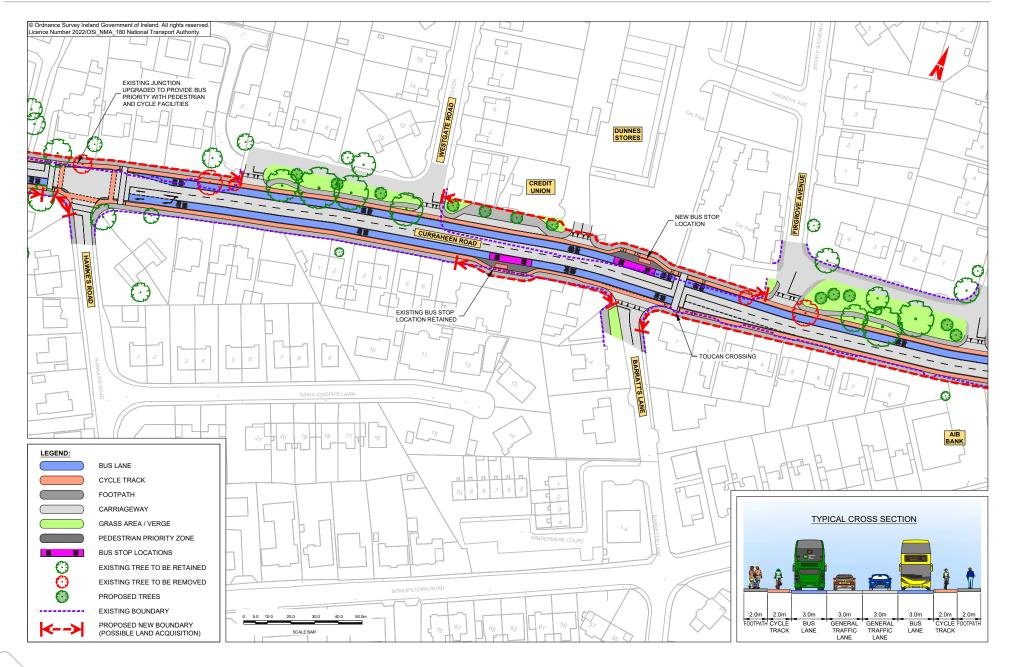
6. Appendices

6.1 Index maps 6.2 Route maps

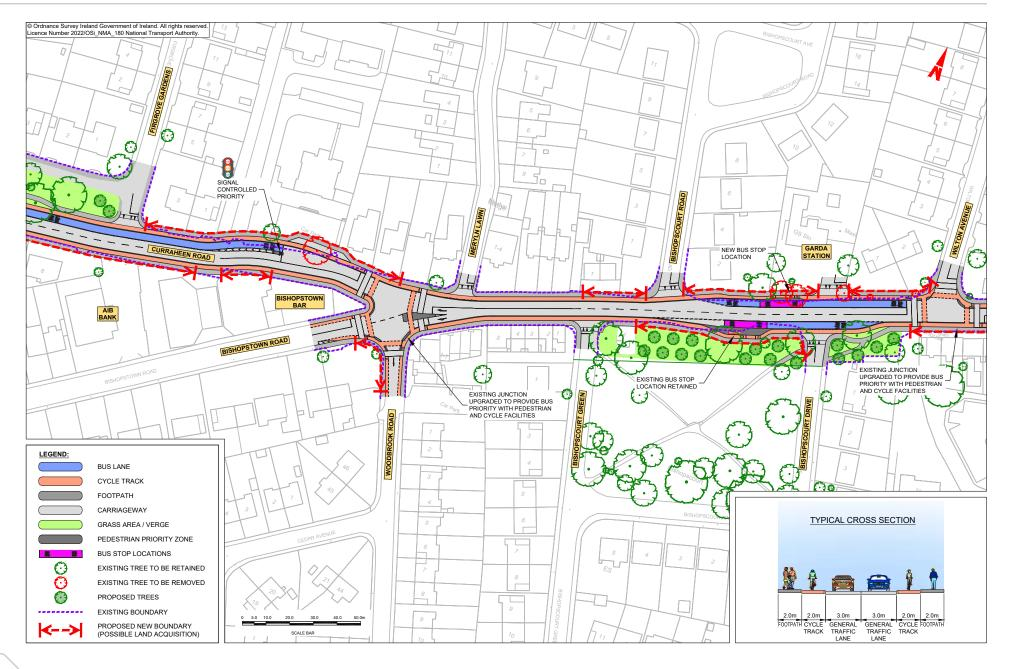


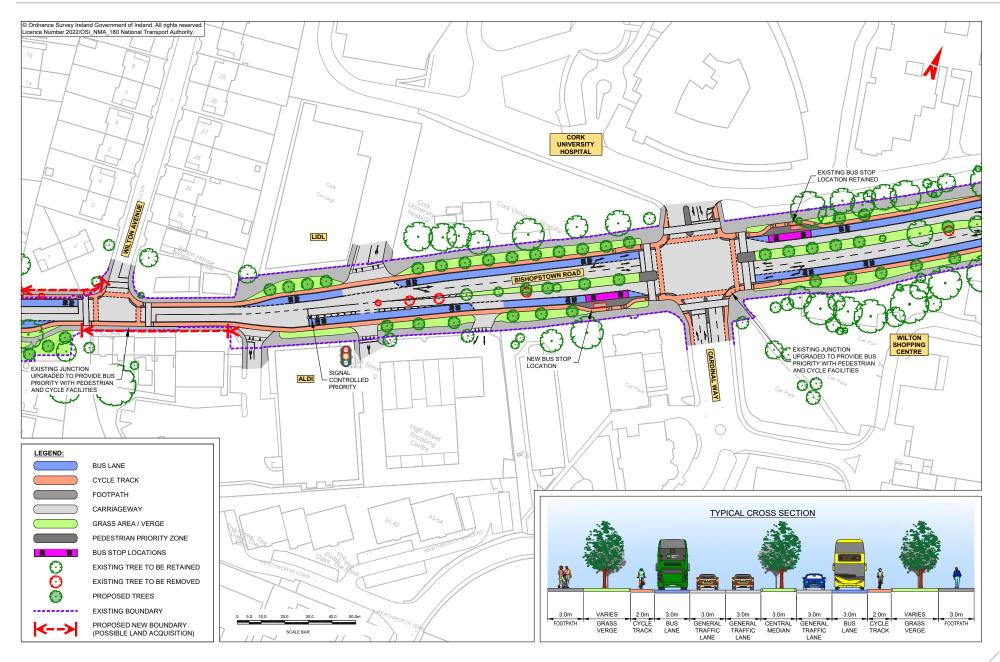


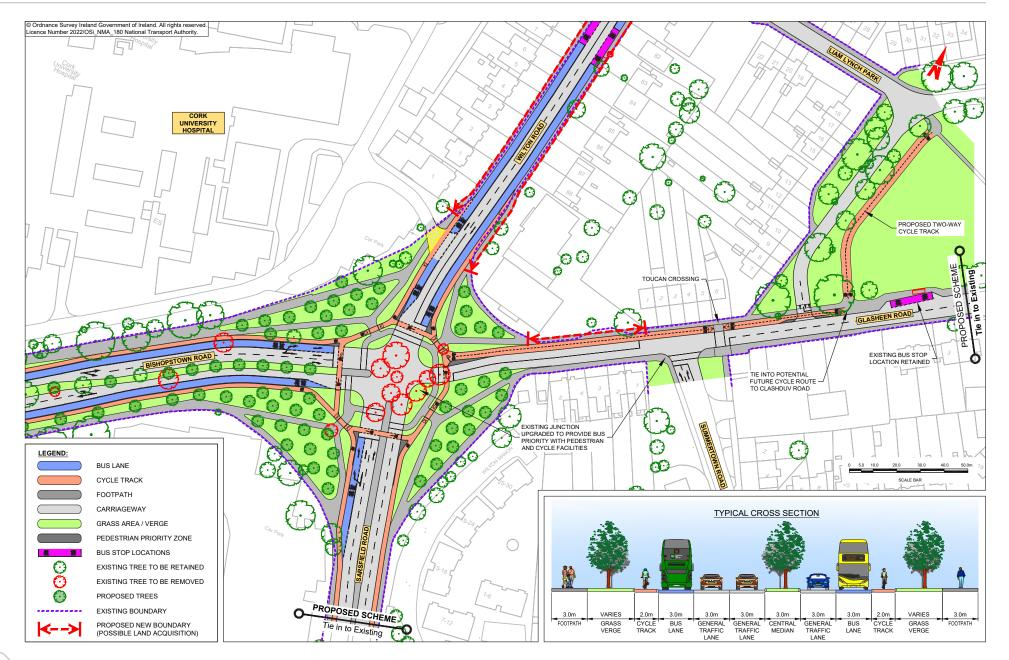


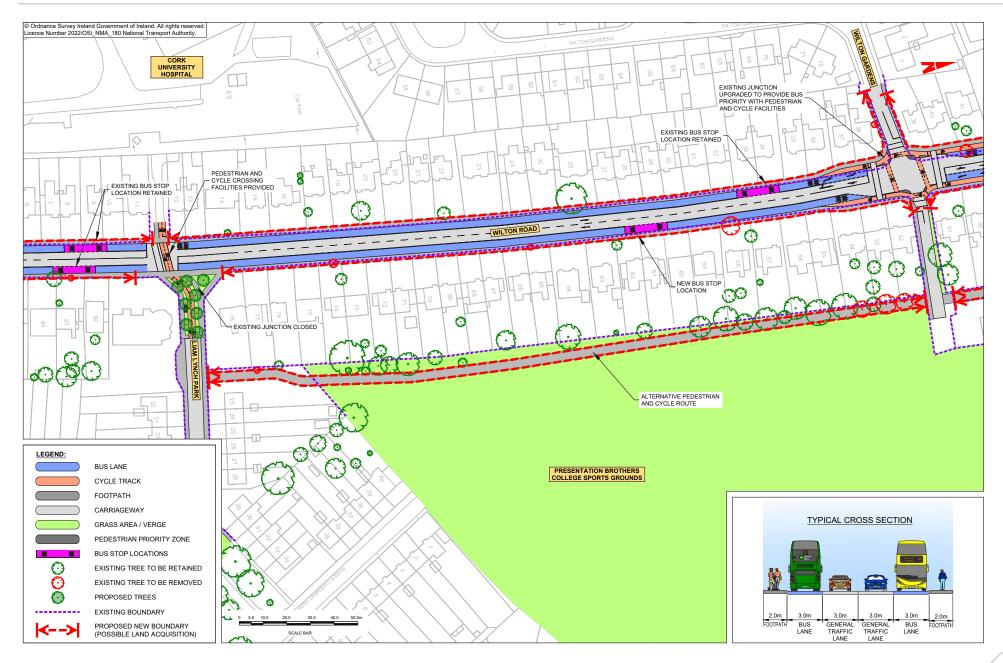


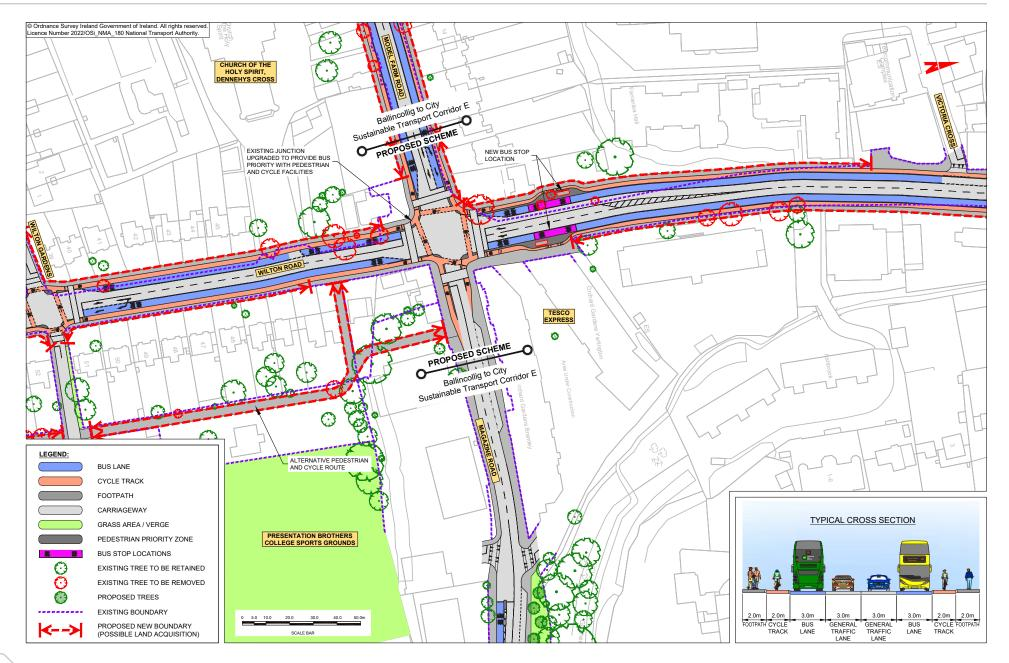


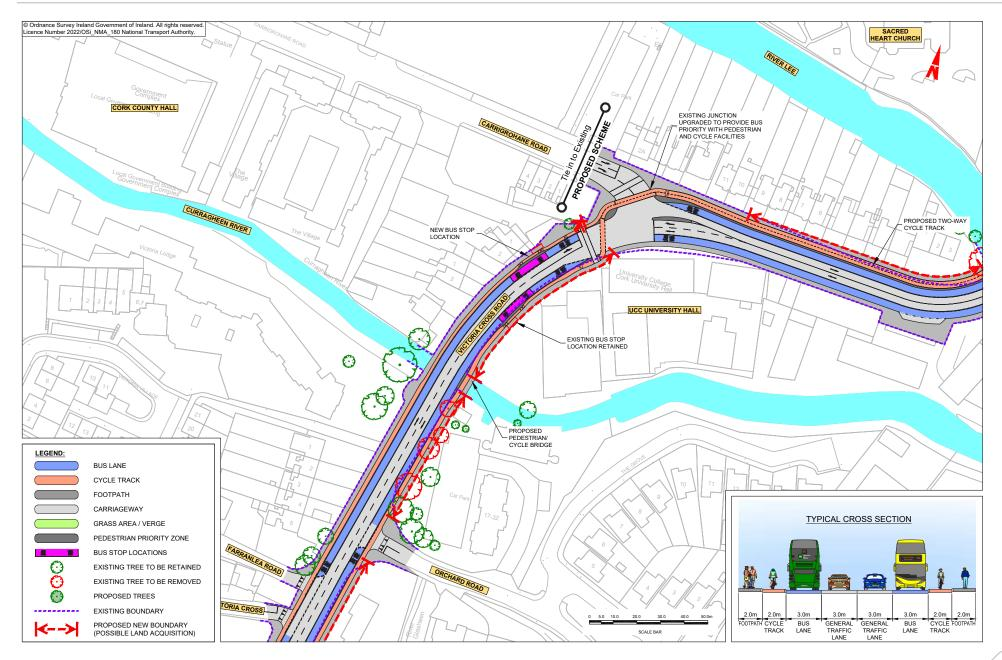


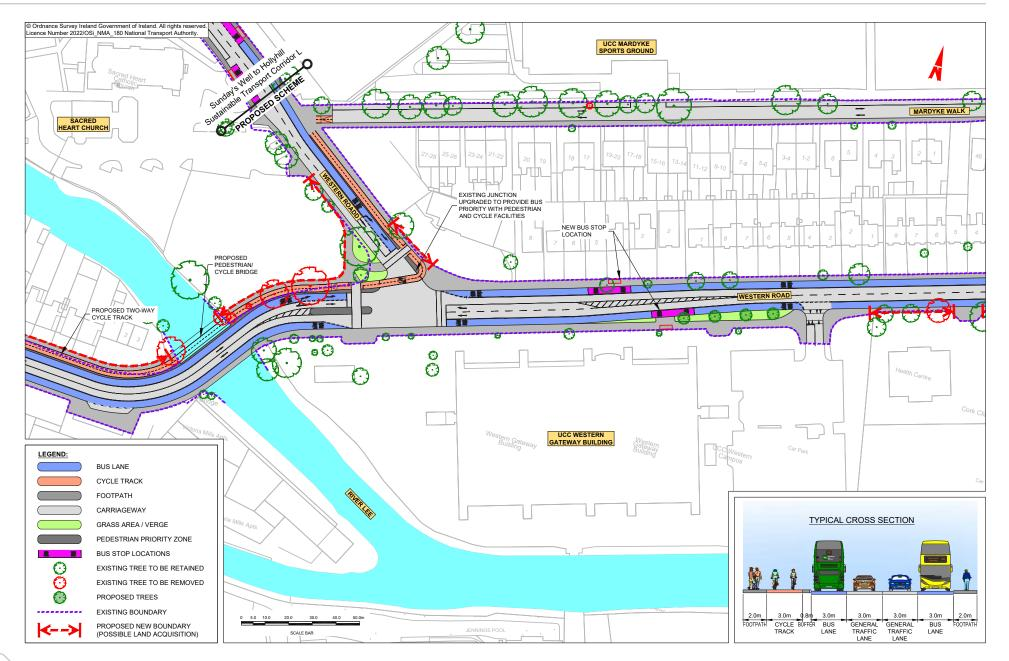




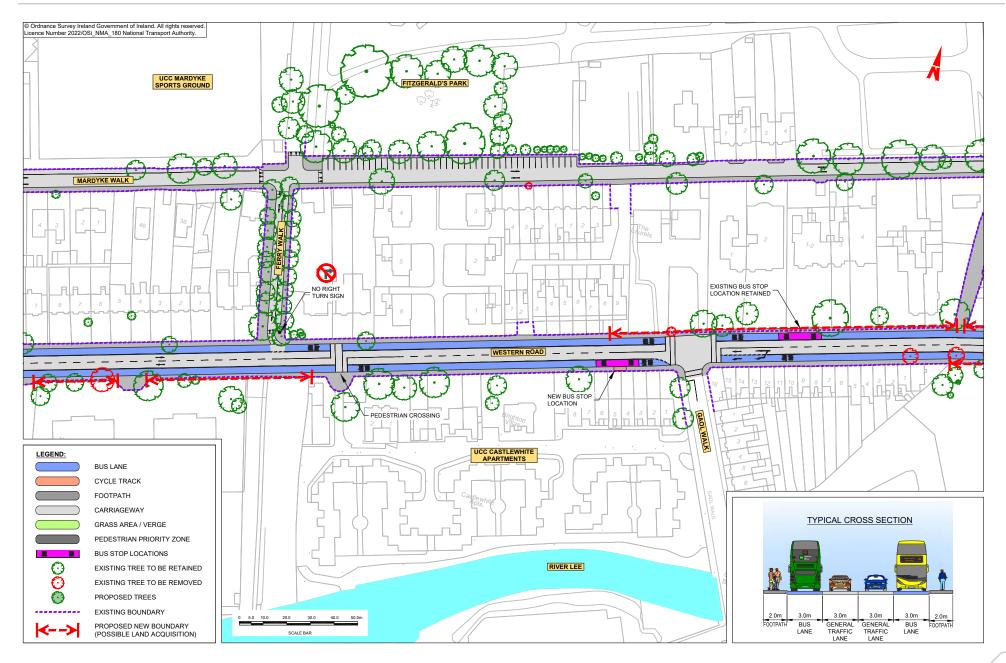


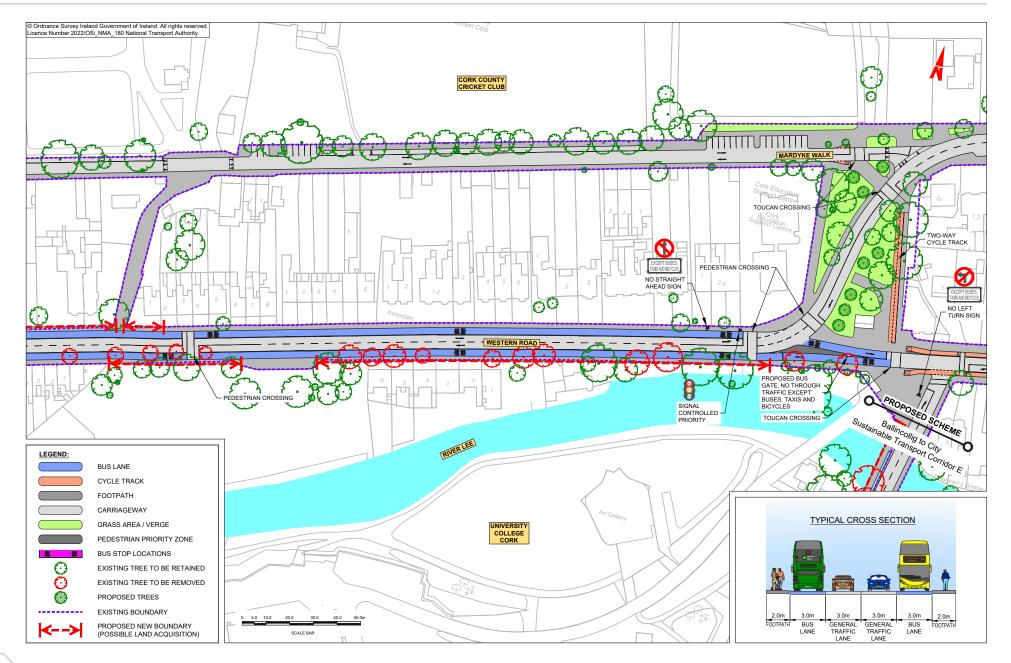


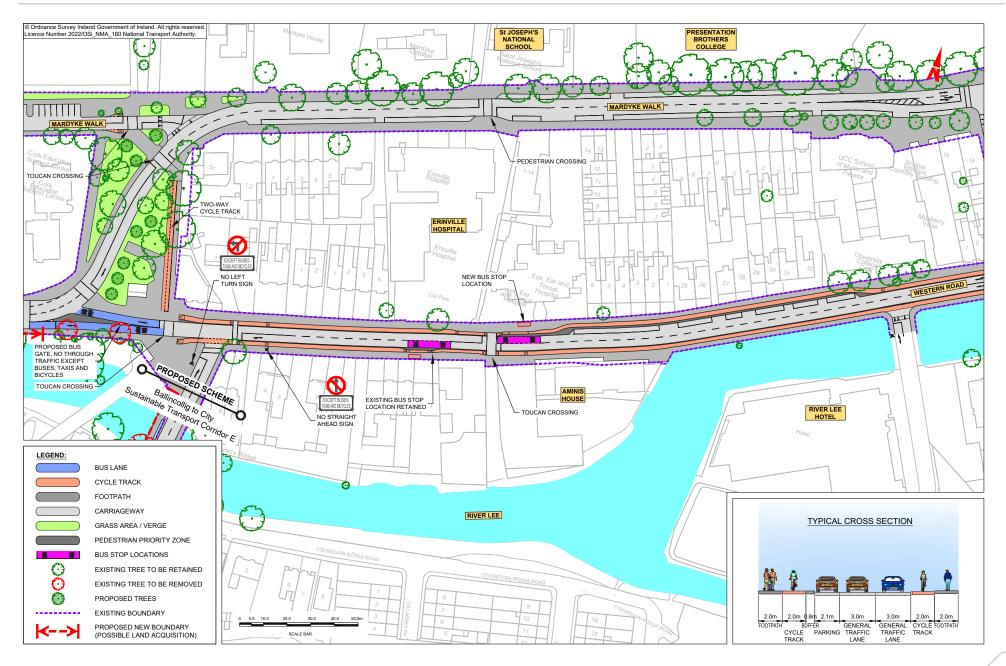


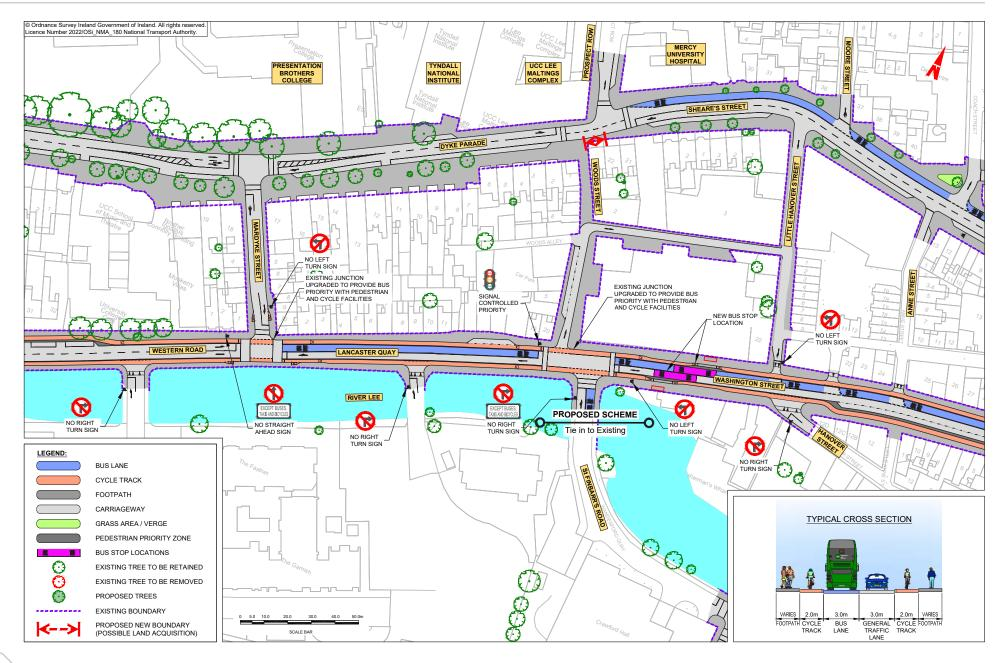



MAP 10: Emerging Preferred Route

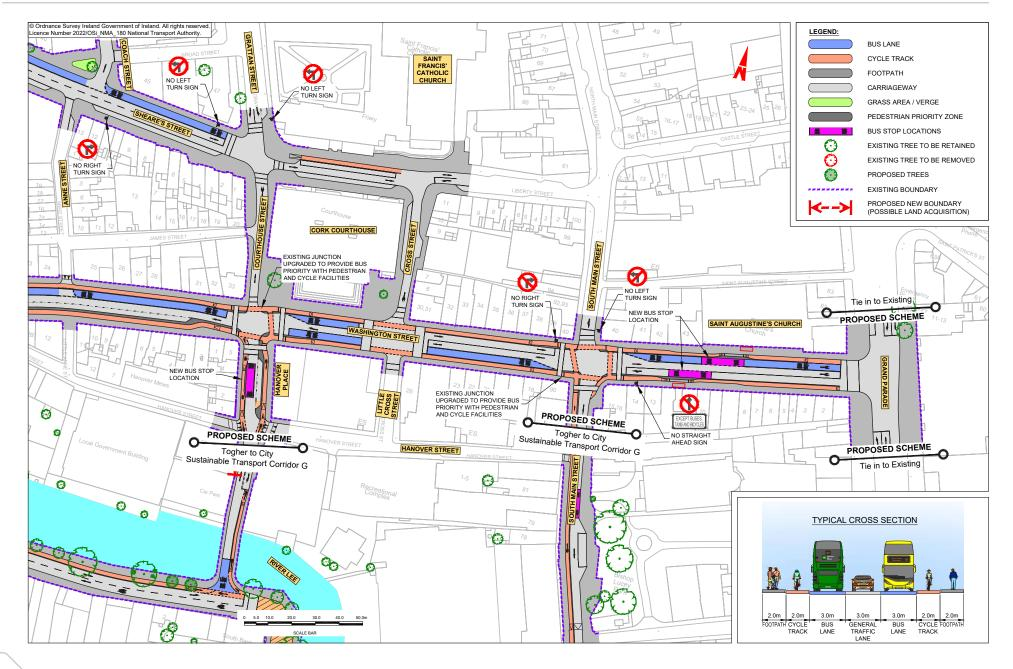


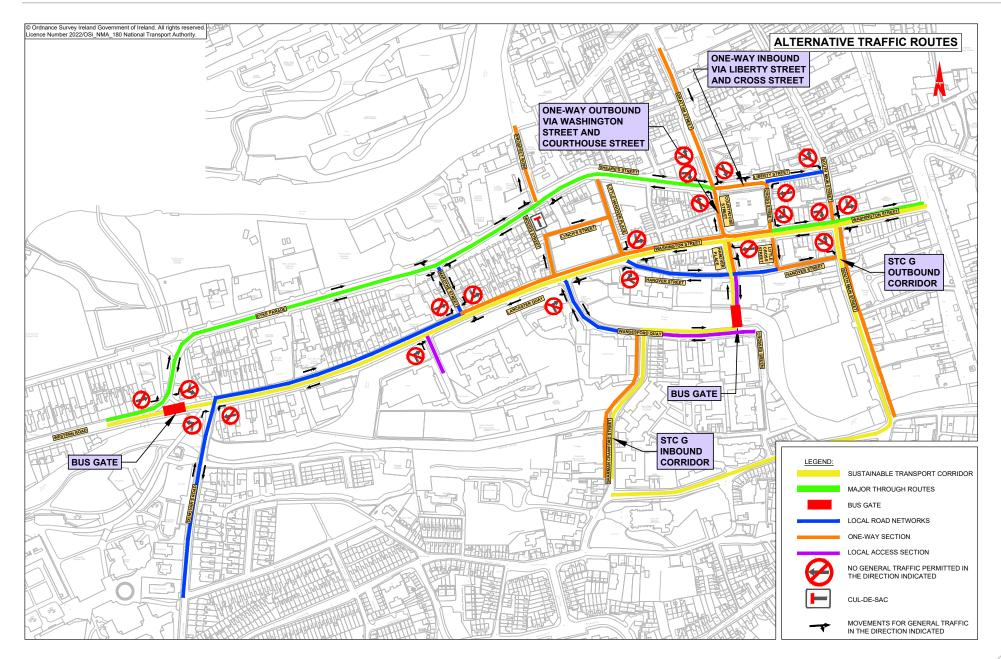














National Transport Authority Harcourt Lane, Dun Sceine, Dublin 2. D02 WT20



Rialtas na hÉireann Government of Ireland